

# State Road (SR) 615/North 25 Street/ M.L. King Jr. Boulevard From North of Avenue Q to St. Lucie Boulevard 443997-1-52-01







THE PRESENTATION WILL BEGIN AT 6:00 PM



# State Road (SR) 615/North 25 Street/ M.L. King Jr. Boulevard From North of Avenue Q to St. Lucie Boulevard 443997-1-52-01







#### **Introductions**

#### **Meet the Team**



Kenzot Jasmin, P.E.
FDOT Project Manager
FDOT District Four, Consultant
Management



Houman Assari, P.E.
Consultant Project Manager
ASA Consultants, Inc.



Carlos M. Rodriguez, P.E. Engineer of Record ASA Consultants, Inc.



Godfrey A.O. Lamptey, P.E. Temporary Traffic Control Engineer of Record GOAL Associates, Inc.

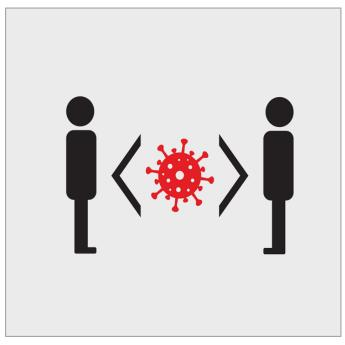


Walna Calixte
Community Outreach Specialist
Infinite Source Communications Group

#### **Agenda**

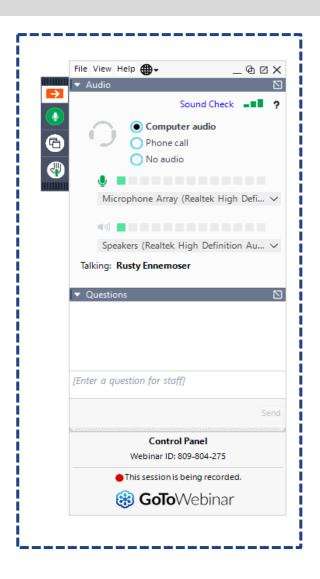
- 1. Technical Information
- 2. Non-Discrimination Policy and Rules of Engagement
- 3. Project Location and Overview
- 4. Existing Roadway
- 5. Proposed Improvements
- 6. Temporary Traffic Control Plan
- 7. Project Schedule and Cost
- 8. Questions and Answers
- 9. Closing and Contact Information

#### **Technical Information**



**COVID-19- Pandemic Measures** 






#### **Public Meeting - Public Notice**









# Non-Discrimination Policy and Rules of Engagement

## **Non-Discrimination Policy**

The Florida Department of Transportation complies with various non-discrimination laws and regulations, including:

Title VI of the Civil Rights Act of 1964

This meeting is being held without regard to race, color, national origin, age, sex, religion, disability, or family status.

#### For questions or concerns, you may contact either:

#### **District Four**

Florida Department of Transportation

District 4 Title VI Coordinator

#### Sharon SinghHagyan

- 3400 West Commercial Boulevard Fort Lauderdale, Florida 33309
- **(954)** 777-4190
- Sharon.SinghHagyan@dot.state.fl.us

#### **Tallahassee Office**

Florida Department of Transportation
State Title VI Coordinator


#### **Jacqueline Paramore**

- 605 Suwannee Street, MS 65 Tallahassee, Florida 32399
- **(850)** 414-4753



# Rules of Engagement







- This Public Meeting is being recorded.
- If you experience technical difficulties, please contact 1-800- 418-0524 so that a member of our technical support team may assist you.
- All Virtual (online) attendees will remain muted throughout the Meeting.
- Virtual (online) attendees are also welcome to submit any
  questions/comments using the GoToWebinar control panel at any time or
  use the "Raise Hand" button on your control panel and a member of our
  team will respond/unmute you during the open discussion.
- All in-person attendees are welcome to submit a question or comment by forming a line after the presentation, during the open discussion.
- If you are participating via Telephone and have questions/comments, feel
  free to submit them to FDOT Project Manager Kenzot Jasmin, P.E. via
  email after the meeting and a response will be provided.

# Project Location and Overview

# Project Limits North of Avenue Q to St. Lucie Boulevard



### **Project Overview**

#### **Proposed Improvements:**

- Provide buffered bicycle lanes by resurfacing the existing roadway
- Replace deficient ADA pedestrian ramps
- Upgrade Guardrail connections to the existing bridge railings
- Upgrade pedestrian lighting at Juanita Ave and St. Lucie Blvd
- Upgrade signing and pavement markings

**Project Length:** 1.255 miles

## Installation of 6' Buffered Bicycle Lanes

- Existing bike lanes widened from 4' to 6'
- A double-line buffer is provided for better delineation
- Green-colored pavement at conflict points to increase driver awareness





## **Lighting Improvements**



Lighting retrofits at existing signalized intersections to improve visibility

## **Existing Roadway**

# **Existing Roadway From Avenue Q to St Lucie Blvd**



## **Proposed Improvements**




What do the Turn Lanes look like now? (sample location shown)

What will they look like after Construction? (sample location shown)




What do the Curb Ramps look like now? (sample location shown)

What will they look like after Construction? (sample location shown)



What does the lighting look like now? (sample location shown)

What will they look like after Construction? (sample location shown)



## **Temporary Traffic Control Plan**

## **Temporary Traffic Control Plan**

- Work will be done in phases to reduce the impacts of construction in the community
- Road will remain open, but lane closures are anticipated
- Milling and resurfacing will be performed at night
- Driveways to properties and street access will always be maintained during construction

# **Project Schedule**and Cost

## **Project Schedule and Cost**

#### **Plans Production:**

90% Plans: June 2021

**Production Plans: October 2021** 

Letting: February 2022

**Estimated Construction Start:** Spring 2022



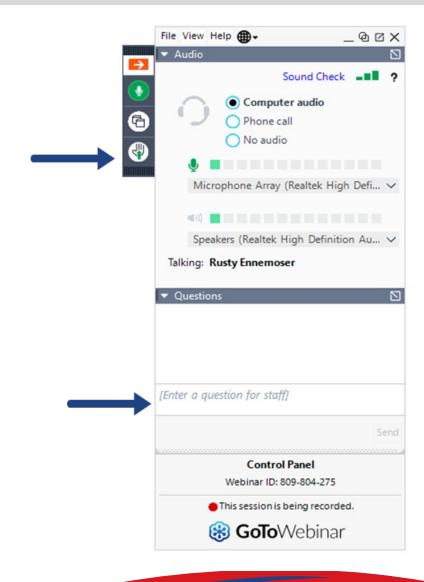
**Estimated Completion:** Spring 2023

**Estimated Construction Cost:** \$1.9 Million

#### **Questions and Answers**

## **Questions and Answers**

- All in-person attendees are welcome to submit a question or comment by forming a line and standing on the designated markers as space permits.
- Virtual (online) attendees are welcome to ask a question or provide a comment, by utilizing the question panel or "Raise Hand" button on the GoToWebinar control panel. Once your microphone is unmuted, please provide your full name first and then your question/comment. Your microphone will remain unmuted until the question/comment has been fully addressed
- If your question is not responded to during the event, a response will be provided in writing following the Public Meeting.




## **Closing and Contact Information**

#### **Additional Comments/Questions**

#### Please submit your comments by August 7, 2021



If your question was not responded to during the event, a response will be provided later.



All comments and questions are part of the **Public Record**.



All registrants will receive a link to the meeting recording.

#### **Contact Information**

If you have additional questions, please contact Kenzot Jasmin, P.E. – FDOT Project Manager at:

Kenzot.Jasmin@dot.state.fl.us



3400 West Commercial Boulevard Fort Lauderdale, FI 33309



(954) 777-4462 or

Toll Free: (866) 336-8435; Ext. 4462



#### **Safe Summer Travel**



Thank you!
Please complete our exit survey!

